# WEST CAMBRIDGE

OUTLINE PLANNING APPLICATION
CONTEXTUAL DRAWINGS



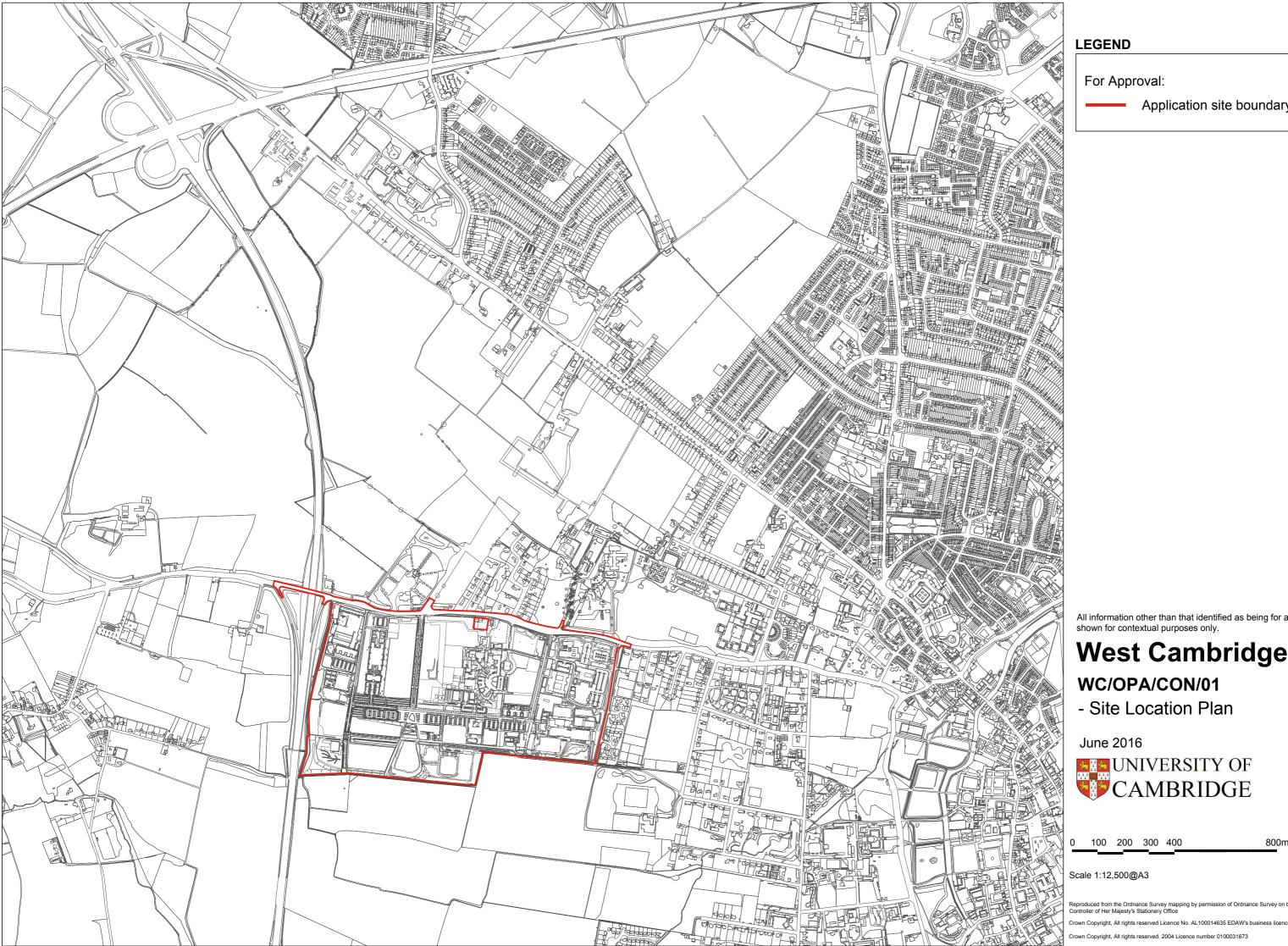


## West Cambridge

**Outline Planning Application – Contextual Drawings** 

The following drawings are submitted to Cambridge City Council for contextual purposes:

- Site Location Plan;
- Land Ownership Plan;
- West Cambridge Site Illustrative Masterplan; and
- Existing Utilities and Ground Levels Plans.



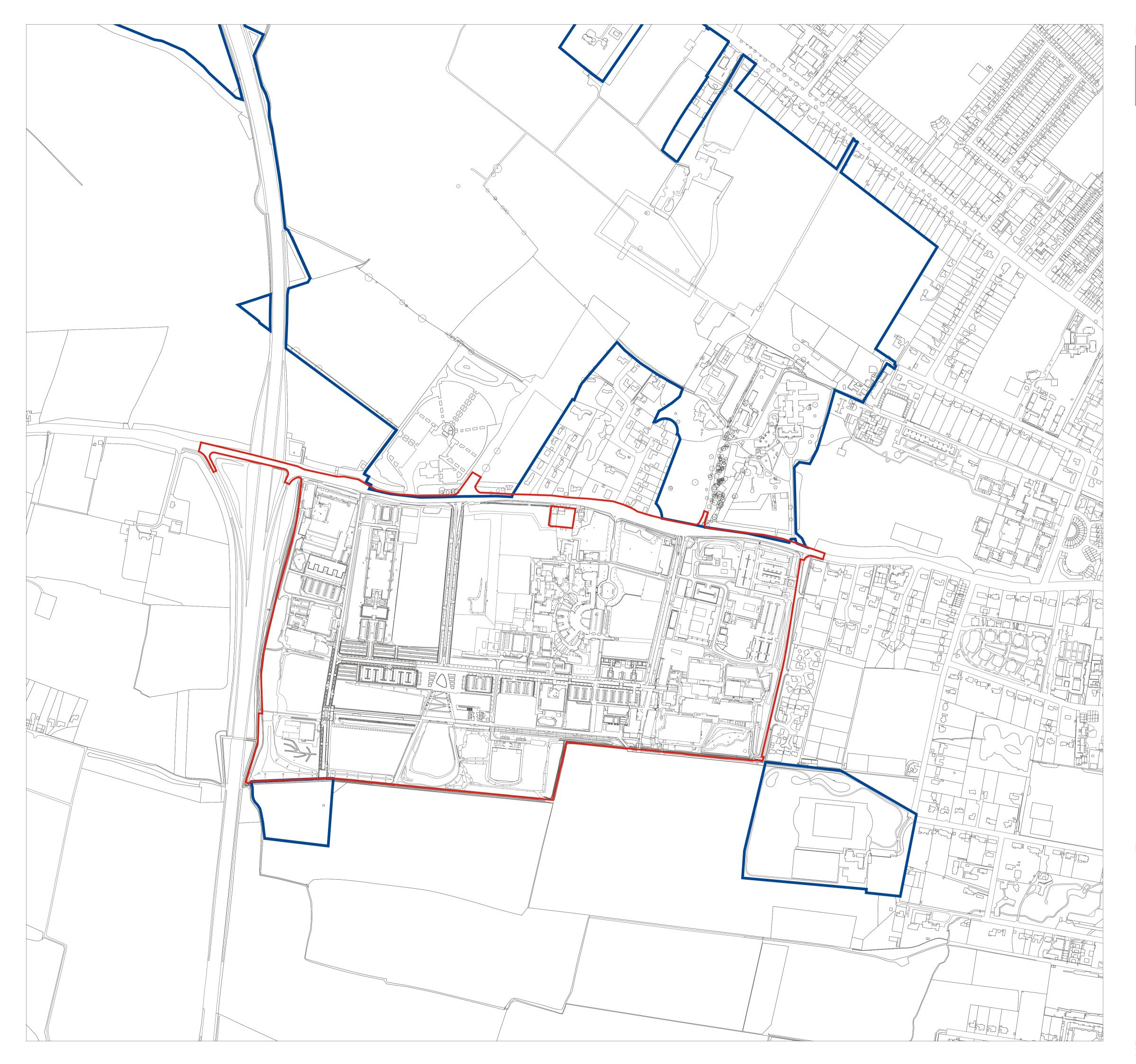
Application site boundary

All information other than that identified as being for approval is shown for contextual purposes only.

## West Cambridge

0	100	200	300	400

800m





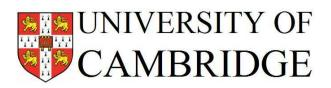
- University ownership boundary
- Application site boundary

All information other than that identified as being for approval is shown for contextual purposes only.

## West Cambridge

WC/OPA/CON/02 - Land Ownership Boundary

June 2016



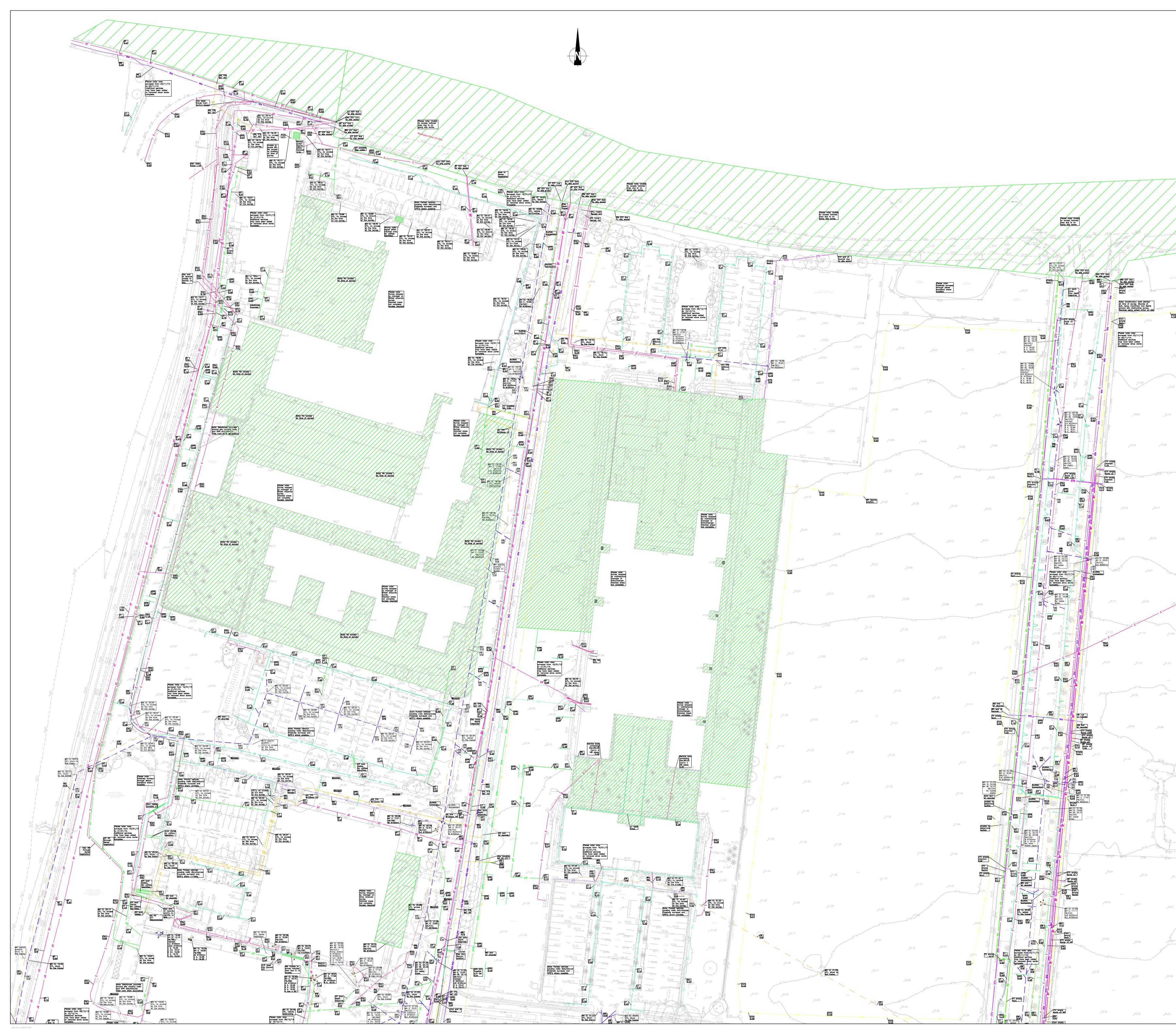


Reproduced from the Ordnance Survey mapping by permission of Ordnance Survey on behalf of the Controller of Her Majesty's Stationery Office Crown Copyright, All rights reserved Licence No. AL100014635 EDAW's business licence Crown Copyright, All rights reserved. 2004 Licence number 0100031673



100m

WEST CAMBRIDGE\_ILLUSTRATIVE MASTERPLAN Scale 1:2000@A1



	BT CABLE	(S)
	СОМ СОММИNI — стv — САВLЕ TV — Е — ЕLECTRIC	CABLE(S)
	F0       FIBREOPT         GAS MAIN         GS       GAS SERV	D ELECTRIC CABLE(S) IC CABLE(S) ICE PENETRATING RADAR (GPR) TRACE
	HOT WATE HOT WATE LIGHTING SEC SECURITY UNIDENTIF	ER PIPE CIRCUIT CABLING FIED TRACE
	WATER M/ WATER SE COMBINED	ERVICE D SEWER /ER
	SURFACE	WATER SEWER
A1 19.30 19 19 19 19 19 19 19 19 19 19 19 19 19		
d Please note: Possively surveyed through dense woodkand where possible. -1 19:39' 19:52 140.5 - 1 0000 11000 00000000000000000000000		
COM 19:07' PRINC 1.3m COM 19:07' PRINC 1.3m COM 19:07' PRINC 1.3m COM 19:07' PRINC 1.3m COM 19:07' PRINC 1.3m 19:07' PRINC 1.3m 10:07' PRINC 1.3m 10:07' PRINC 1.3m 10:07' PRINC 1.3m 10:07'		
3719.2419.29*		
19.40		
\$`6L +15.51 <sup>'61</sup> +19.5		
19.81 +19.86 +19.82 g		
+19.94 0 <sup>00</sup> + <sup>20.04</sup> 0 <sup>0</sup> 0 <sup>2</sup> + <sup>20.01</sup>		
↓20.04 +20.16 ↓ 20.04 ↓20.16 ↓		
**** 20.12		
*20.12 20.13   		
*20.30 *20.36 *20.46 *20.46		
0.50 9.02 +20.51 *20.55		
Elec 1.10 +20.67 +20.59 +2		
+ <sup>20.67</sup> + <sup>20.67</sup> + <sup>20.59</sup> * <sup>20.68</sup> + <sup>20.7</sup> + <sup>20.82</sup> * <sup>20.96</sup> + <sup>20.96</sup> + <sup>20.96</sup> + <sup>20.7</sup> * <sup>20.96</sup> * <sup>20.7</sup>		
*c 21.00 V0 +21.42		
*21.20 *21.20 *21.20 *21.20 *21.20 *21.20 *21.20 *21.20 *21.50		
*20.93		
* <sup>21.58</sup> * <sup>21.77</sup> * <sup>21.58</sup> <sup>10</sup> <sup>10</sup> <sup>10</sup> <sup>10</sup> <sup>10</sup> <sup>10</sup> <sup>10</sup> <sup>10</sup>		
21.58 21.5 21.5 21.5 21.5 21.5 21.5 21.5 21.5 21.5	Mark Davision	
$\begin{array}{c ccccccccccccccccccccccccccccccccccc$	Mark Revision SCALING NOTE: Do <u>not</u> scale from this drawing. If in doubt UTILITIES NOTE: The position of any existing public or privat drawing is believed to be correct, but no warranty to this is ex be present but not shown. The Contractor is therefore advise	e sewers, utility services, plant or apparatus shown on this pressed or implied. Other such plant or apparatus may also
20:85	any existing sewers, services, plant or apparatus may affect h Drawing Issue Status	
Grass	EXISTING UTILITIES	
20.55 20.5 20.43 20.46 20.49	SHEET 1 OF 6 WEST CAMBRIDGE DE	
AT ALL AND	Client UNIVERSITY OF CAMBRIDGE	
	Date of 1st Issue Designed Drawn 24.12.15 DRM DRM	peterbrett
	A0 Scale Checked Approved 1:500@A0 ST - Drawing Number Revision	Offices throughout the UK and Europe <b>www.peterbrett.com</b> © Peter Brett Associates LLP
	31500/2001/SK20 -	CAMBRIDGE Tel: 01223 882000

1 surveyed existing utilities (1-500 sheets).dw

File Location: j:\31500 west cambridge masterplan\drawings\temp\31500\_sk1